

ENVIRONMENTAL PLANNING AND ASSESSMENT ACT 1979 CITY OF HOLROYD LOCAL ENVIRONMENTAL PLAN 2013 PROPOSED AMENDMENT H3 – Brewer Crescent Precinct

Local Zoning (LZN)

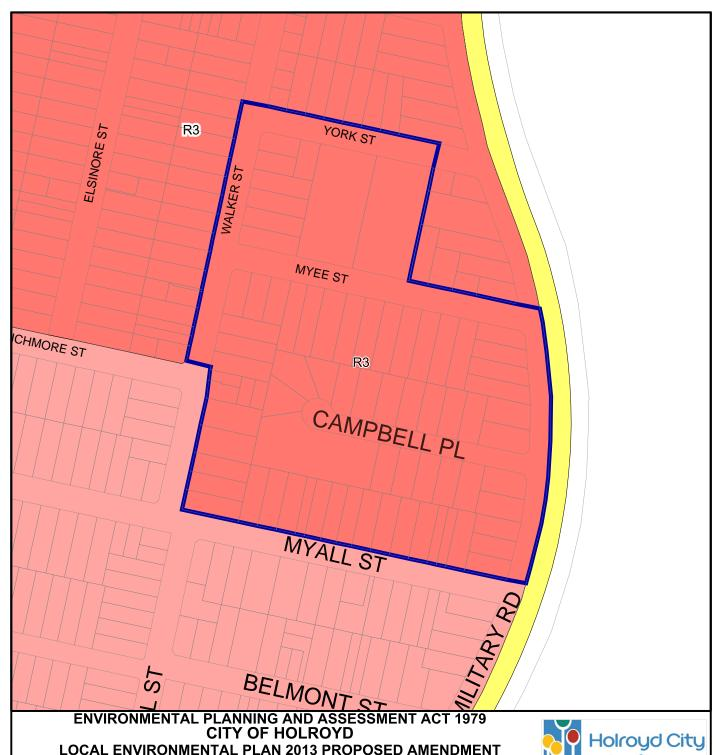
Neighbourhood Centre	B1	Low Density Residential	R2
Local Centre	B2	Medium Density Residential	R3
Mixed Use	B4	High Density Residential	R4
Business Development	B5	Public Recreation	RE1
Enterprise Corridor	B6	Private Recreation	RE2
Business Park	B7	Infrastructure	SP2
Environmental Conservation	E2	Unzoned Land	UL
General Industrial	IN1	SEPP (Major Development) 2005	MD
Light Industrial	IN2	SEPP (Western Sydney Employment Area) 2009	WSE



Print Date: 20/01/2014



COPYRIGHT & DISCLAIMER: Land and Property Information LPI Panorama Ave, BATHURST 2795 www.lpi.nsw.gov.au



LOCAL ENVIRONMENTAL PLAN 2013 PROPOSED AMENDMENT H4 – Campbell Place Precinct Local Zoning (LZN)

B1

B2

Neighbourhood Centre Local Centre Mixed Use

B4 B5 **Business Development**

Enterprise Corridor B6

Business Park В7 **Environmental Conservation** E2

General Industrial IN1 Light Industrial IN2 Low Density Residential

R3 Medium Density Residential

R2

R4

RE1

RE2

SP2

UL

MD

WSE

High Density Residential

Public Recreation

Private Recreation Infrastructure

Unzoned Land

SEPP (Major Development) 2005

SEPP (Western Sydney Employment Area) 2009

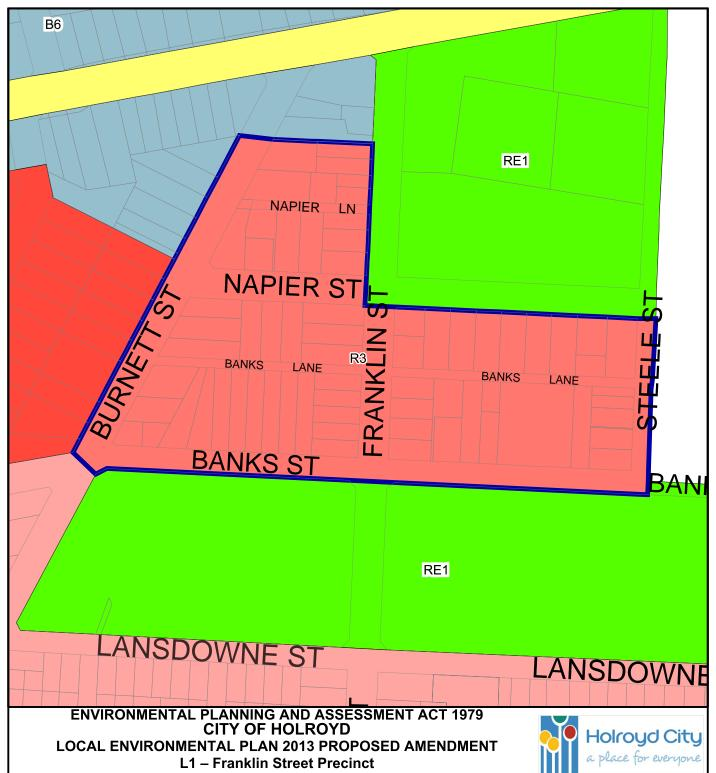


Print Date: 20/01/2014



Scale 1: 3000

COPYRIGHT & DISCLAIMER: Land and Property Information LPI Panorama Ave, BATHURST 2795 www.lpi.nsw.gov.au



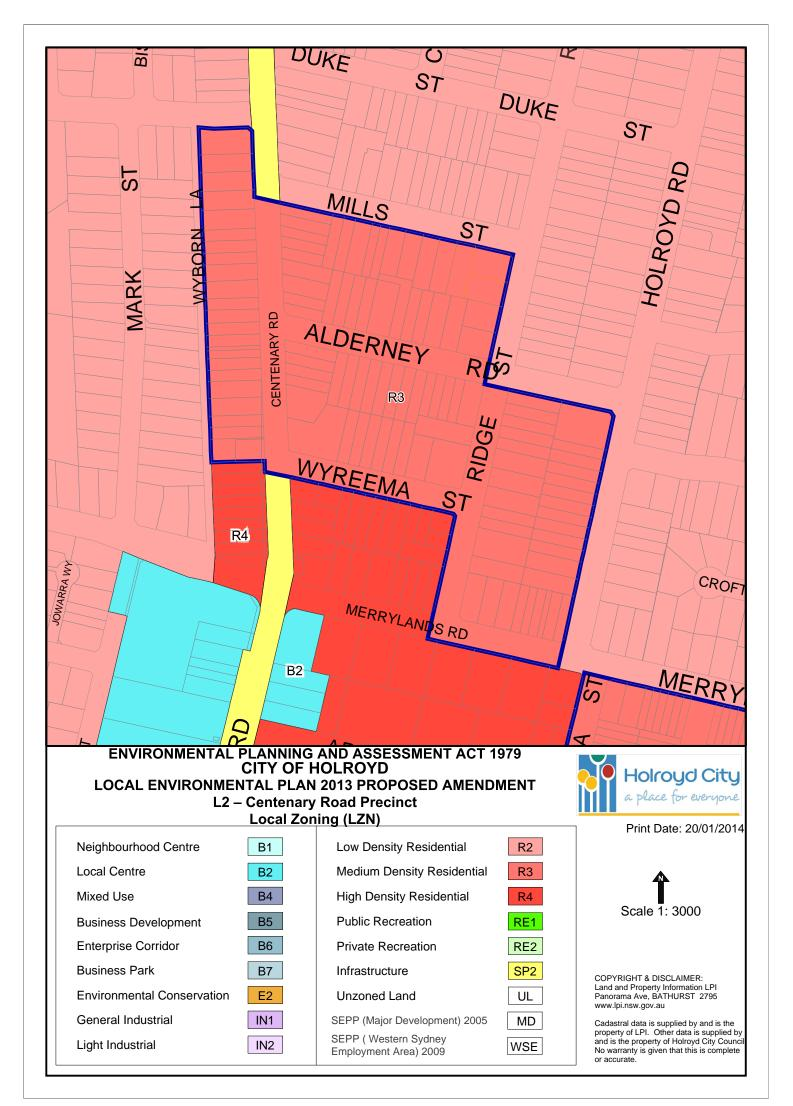
Neighbourhood Centre R2 B1 Low Density Residential Local Centre Medium Density Residential R3 B2 Mixed Use B4 High Density Residential R4 B5 **Public Recreation** RE1 **Business Development** B6 **Enterprise Corridor** Private Recreation RE2 **Business Park** B7 Infrastructure SP2 **Environmental Conservation** E2 **Unzoned Land** UL General Industrial IN1 SEPP (Major Development) 2005 MD SEPP (Western Sydney Light Industrial IN2 WSE Employment Area) 2009

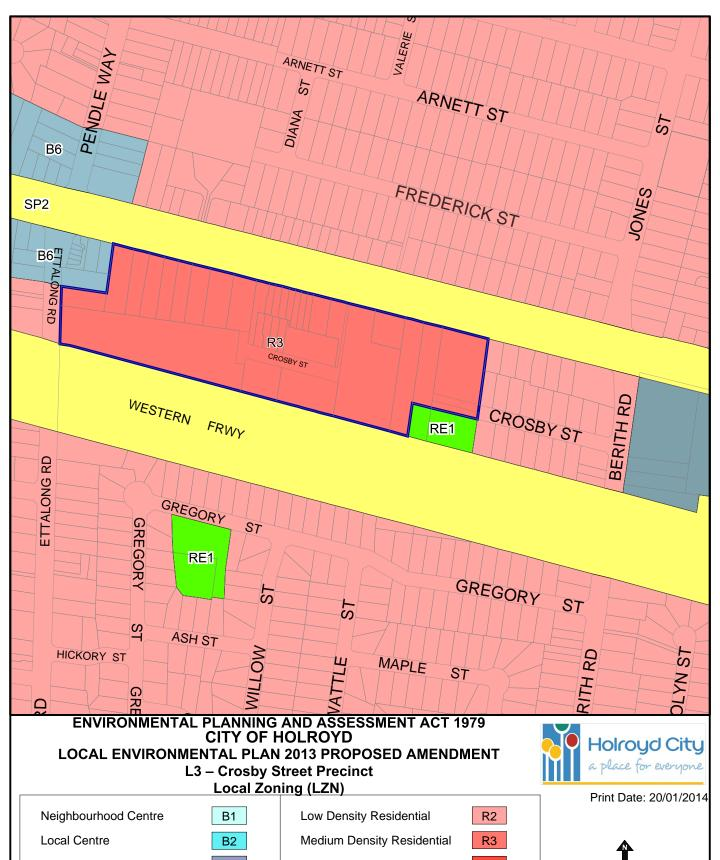


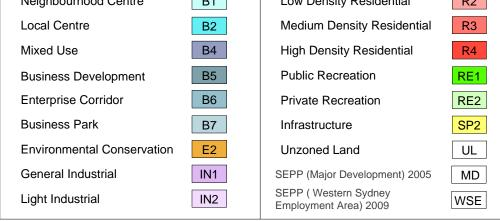
Print Date: 20/01/2014



COPYRIGHT & DISCLAIMER: Land and Property Information LPI Panorama Ave, BATHURST 2795 www.lpi.nsw.gov.au



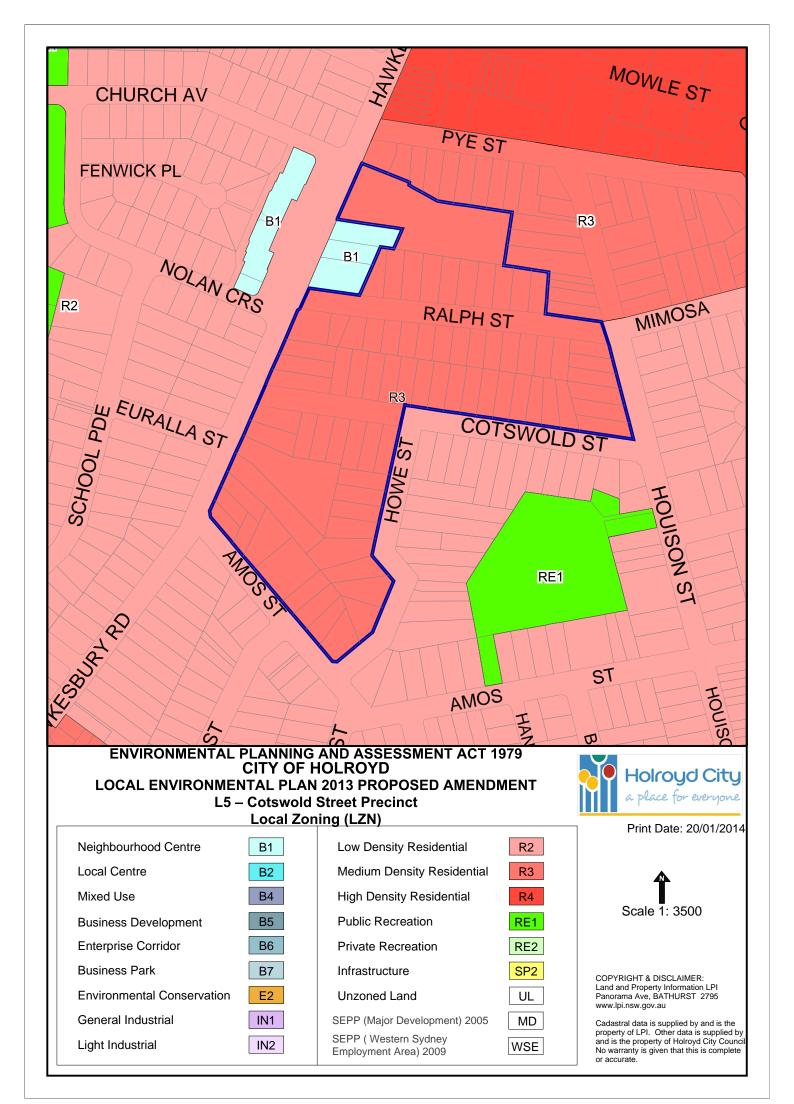


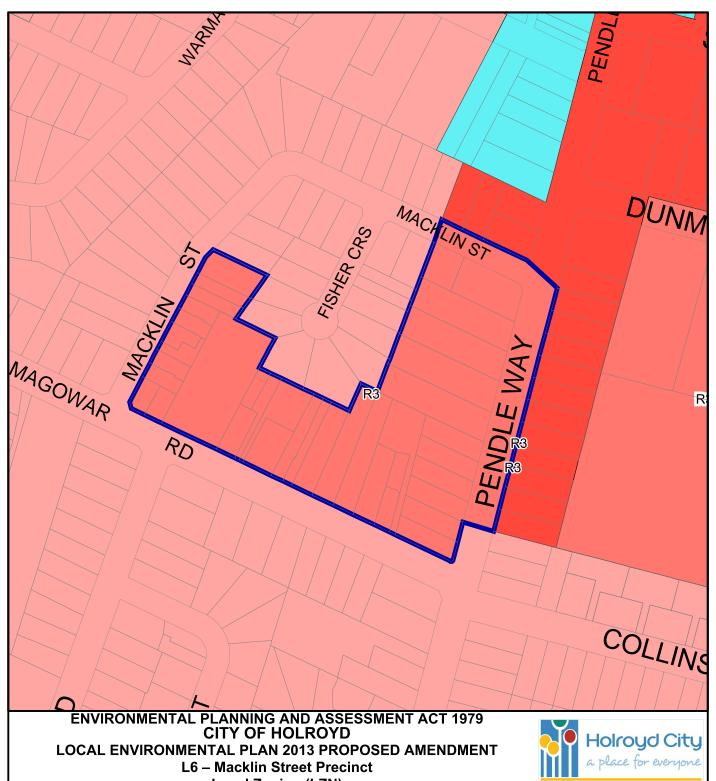




Scale 1: 4000

COPYRIGHT & DISCLAIMER: Land and Property Information LPI Panorama Ave, BATHURST 2795 www.lpi.nsw.gov.au



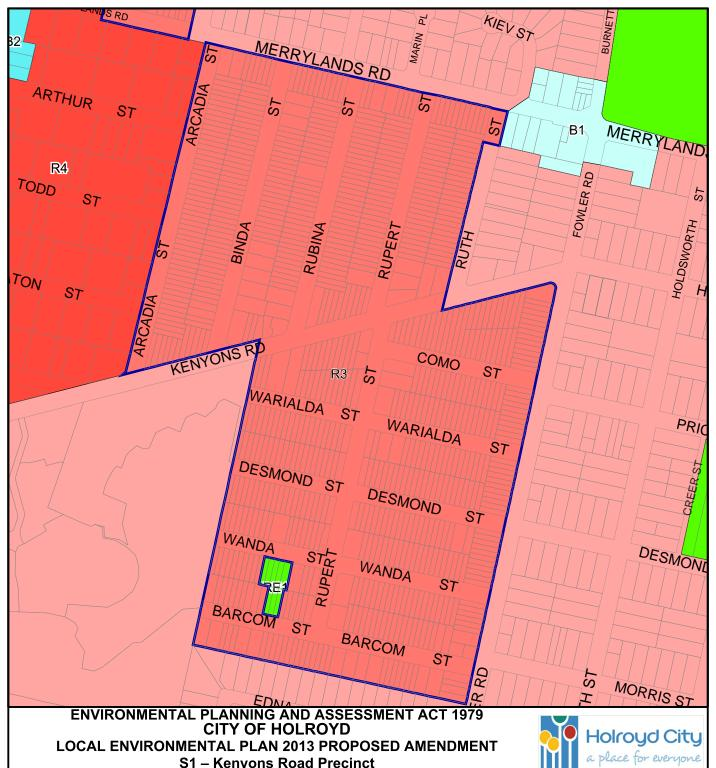


Neighbourhood Centre Low Density Residential R2 B1 R3 Local Centre Medium Density Residential B2 Mixed Use B4 High Density Residential R4 B5 **Public Recreation** RE1 **Business Development Enterprise Corridor** B6 Private Recreation RE2 **Business Park** B7 Infrastructure SP2 **Environmental Conservation** E2 **Unzoned Land** UL General Industrial IN1 SEPP (Major Development) 2005 MD SEPP (Western Sydney Light Industrial IN2 WSE Employment Area) 2009

Print Date: 20/01/2014



COPYRIGHT & DISCLAIMER: Land and Property Information LPI Panorama Ave, BATHURST 2795 www.lpi.nsw.gov.au



S1 – Kenyons Road Precinct Local Zoning (LZN)

Neighbourhood Centre B1 Local Centre B2 Mixed Use B4 B5 **Business Development Enterprise Corridor** B6 **Business Park** В7 **Environmental Conservation** E2 General Industrial IN1 Light Industrial IN2

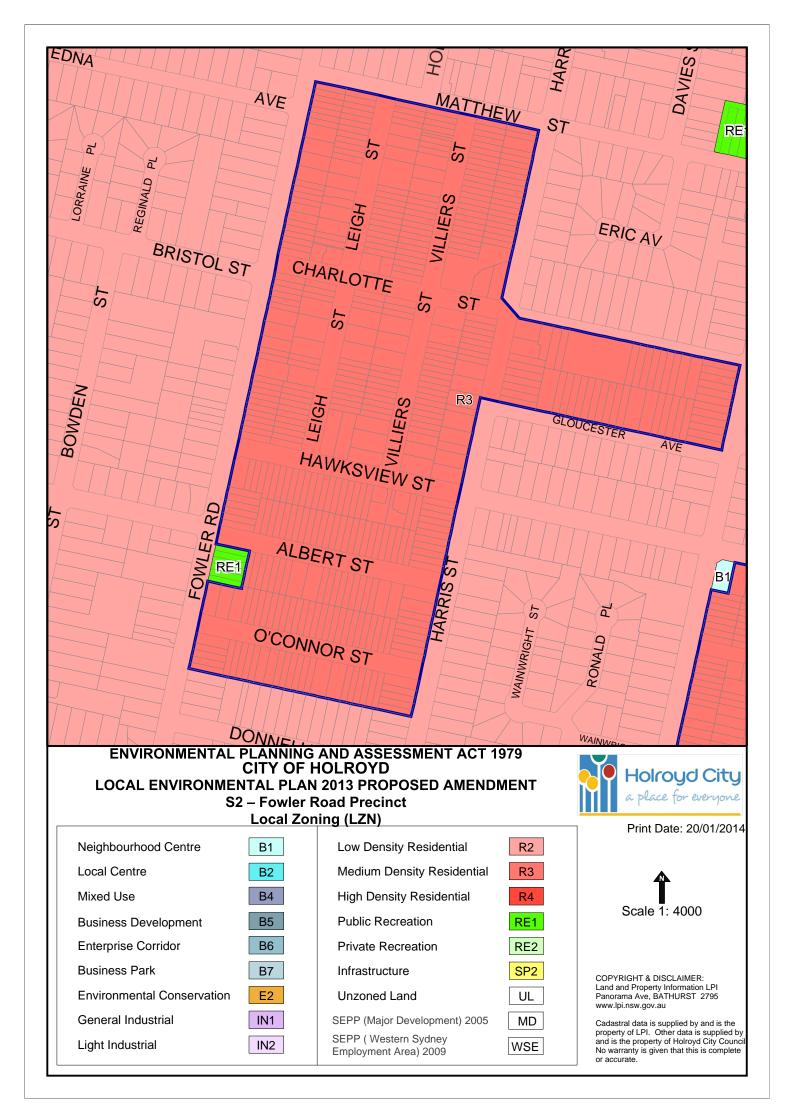
R2 Low Density Residential Medium Density Residential R3 High Density Residential R4 **Public Recreation** RE1 Private Recreation RE2 Infrastructure SP2 **Unzoned Land** UL SEPP (Major Development) 2005 MD SEPP (Western Sydney WSE Employment Area) 2009

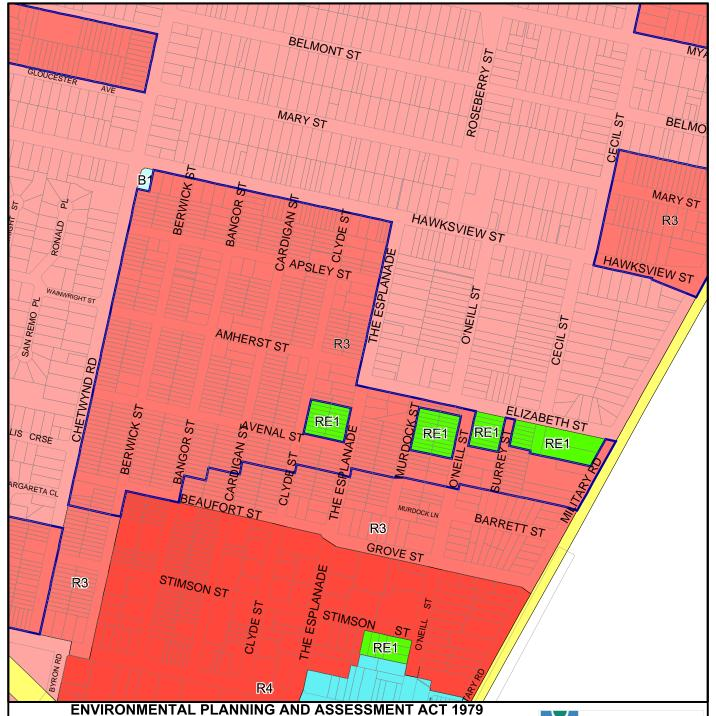


Print Date: 20/01/2014



COPYRIGHT & DISCLAIMER: Land and Property Information LPI Panorama Ave, BATHURST 2795 www.lpi.nsw.gov.au





ENVIRONMENTAL PLANNING AND ASSESSMENT ACT 1979 CITY OF HOLROYD LOCAL ENVIRONMENTAL PLAN 2013 PROPOSED AMENDMENT S3 – Amherst & O'Neill Streets Precinct Local Zoning (LZN)

Neighbourhood Centre B1 Local Centre B2 Mixed Use B4 B5 **Business Development** B6 **Enterprise Corridor Business Park** В7 **Environmental Conservation** E2 General Industrial IN1 Light Industrial IN2

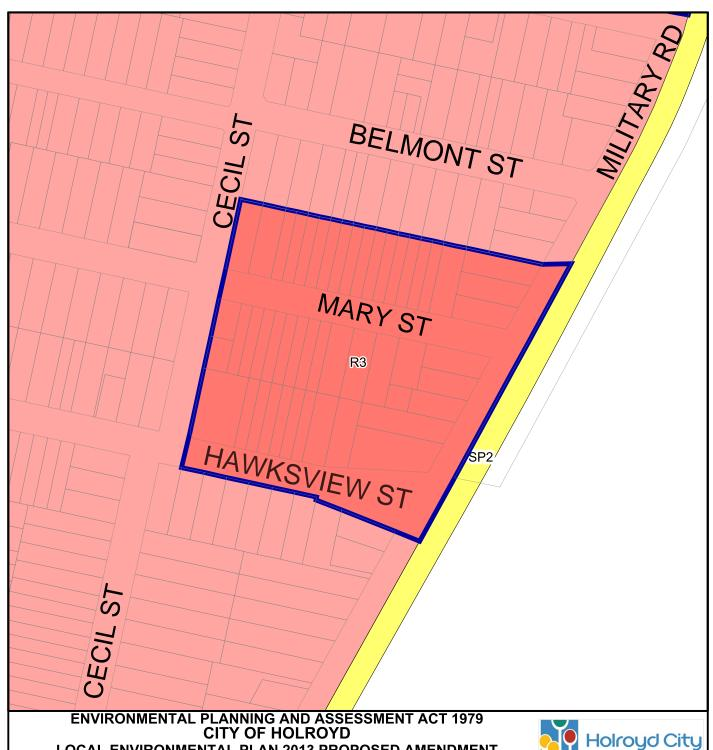
R2 Low Density Residential Medium Density Residential R3 High Density Residential R4 **Public Recreation** RE1 Private Recreation RE2 Infrastructure SP2 **Unzoned Land** UL SEPP (Major Development) 2005 MD SEPP (Western Sydney WSE Employment Area) 2009



Print Date: 20/01/2014



COPYRIGHT & DISCLAIMER: Land and Property Information LPI Panorama Ave, BATHURST 2795 www.lpi.nsw.gov.au



LOCAL ENVIRONMENTAL PLAN 2013 PROPOSED AMENDMENT S4 – Mary Street Precinct Local Zoning (LZN)

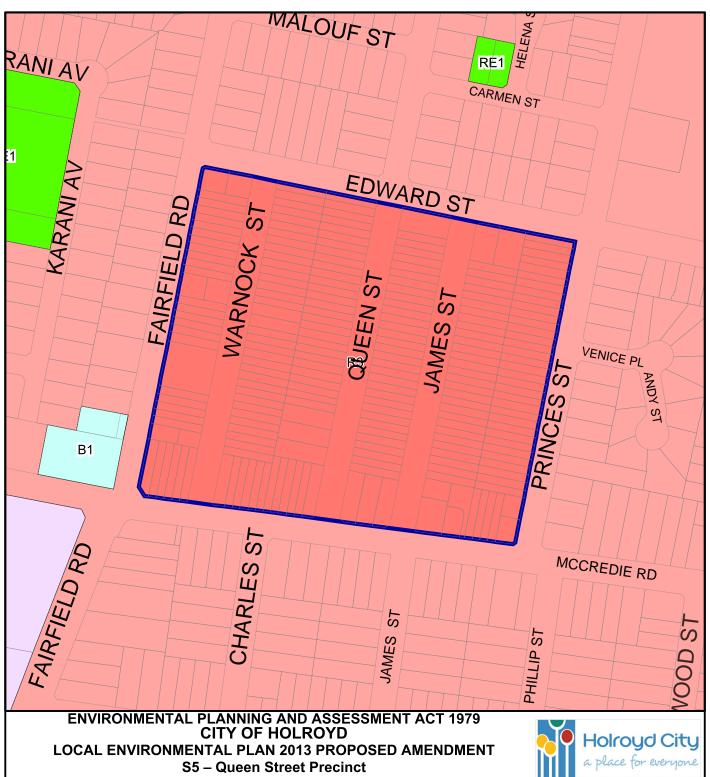
Neighbourhood Centre R2 B1 Low Density Residential Local Centre Medium Density Residential R3 B2 Mixed Use B4 R4 High Density Residential B5 **Public Recreation** RE1 **Business Development** B6 **Enterprise Corridor** Private Recreation RE2 **Business Park** B7 Infrastructure SP2 **Environmental Conservation** E2 **Unzoned Land** UL General Industrial IN1 SEPP (Major Development) 2005 MD SEPP (Western Sydney Light Industrial IN2 WSE Employment Area) 2009



Print Date: 20/01/2014



COPYRIGHT & DISCLAIMER: Land and Property Information LPI Panorama Ave, BATHURST 2795 www.lpi.nsw.gov.au



Neighbourhood Centre R2 B1 Low Density Residential Local Centre Medium Density Residential R3 B2 Mixed Use B4 R4 High Density Residential B5 **Public Recreation** RE1 **Business Development** B6 **Enterprise Corridor** Private Recreation RE2 **Business Park** В7 Infrastructure SP2 E2 **Environmental Conservation Unzoned Land** UL General Industrial IN1 SEPP (Major Development) 2005 MD SEPP (Western Sydney Light Industrial IN2 WSE Employment Area) 2009

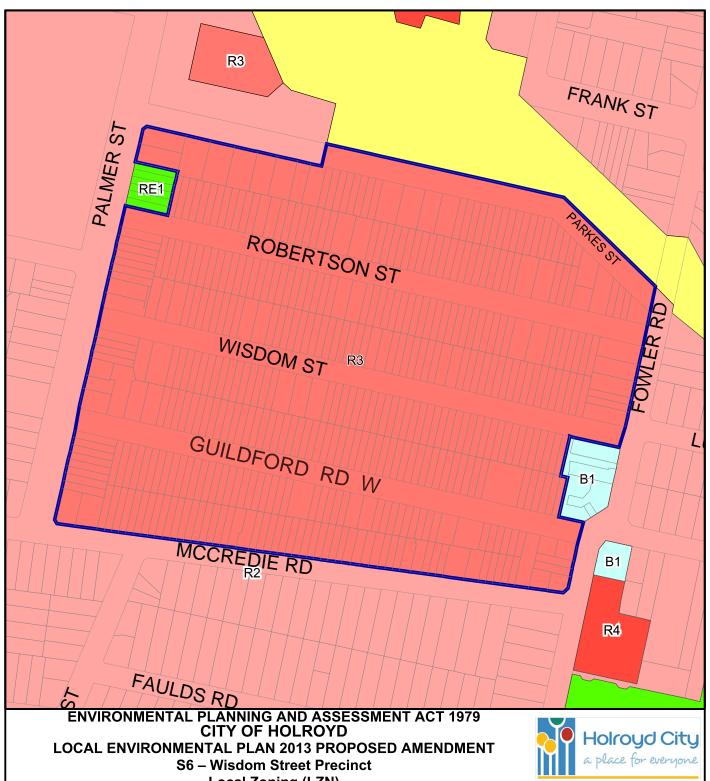


Print Date: 20/01/2014



Scale 1: 3000

COPYRIGHT & DISCLAIMER: Land and Property Information LPI Panorama Ave, BATHURST 2795 www.lpi.nsw.gov.au

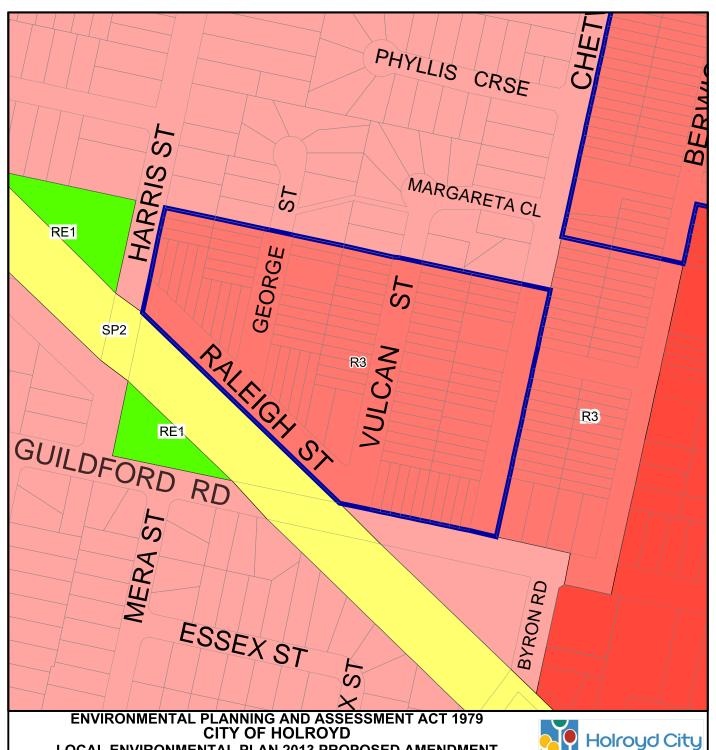


Neighbourhood Centre R2 B1 Low Density Residential Local Centre Medium Density Residential R3 B2 Mixed Use B4 R4 High Density Residential B5 **Public Recreation** RE1 **Business Development** B6 **Enterprise Corridor** Private Recreation RE2 **Business Park** В7 Infrastructure SP2 **Environmental Conservation** E2 **Unzoned Land** UL General Industrial IN1 SEPP (Major Development) 2005 MD SEPP (Western Sydney Light Industrial IN2 WSE Employment Area) 2009

Print Date: 20/01/2014



COPYRIGHT & DISCLAIMER: Land and Property Information LPI Panorama Ave, BATHURST 2795 www.lpi.nsw.gov.au



LOCAL ENVIRONMENTAL PLAN 2013 PROPOSED AMENDMENT S7 – Vulcan Street Precinct Local Zoning (LZN)

Neighbourhood Centre Local Centre

B2

B1

B4

B5

B6

B7

E2

IN1

Business Development

Enterprise Corridor

Mixed Use

Business Park

Environmental Conservation

General Industrial

Light Industrial IN2 Low Density Residential

Medium Density Residential

R2

R3

R4

RE1

RE2

SP2

UL

MD

WSE

High Density Residential

Public Recreation Private Recreation

Infrastructure

Unzoned Land

SEPP (Major Development) 2005

SEPP (Western Sydney Employment Area) 2009

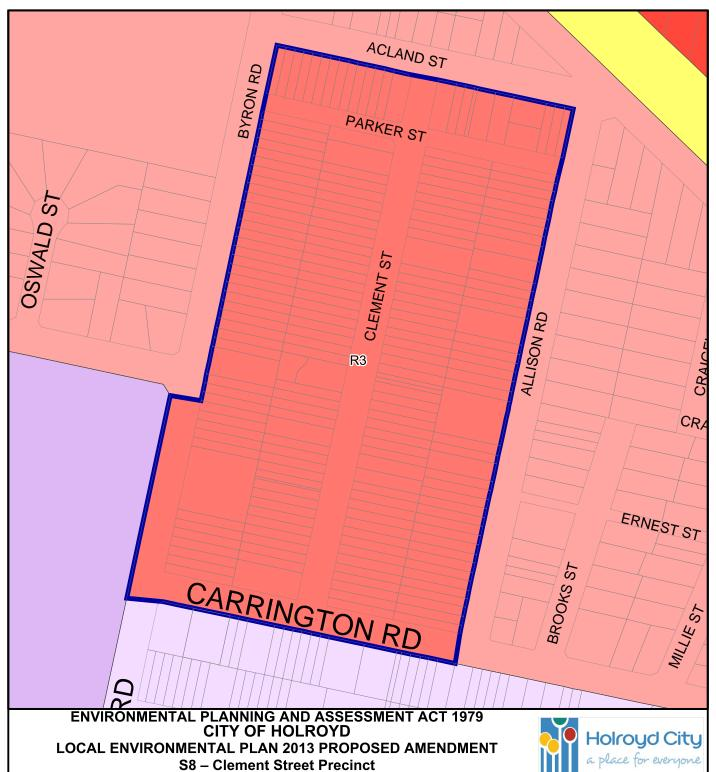


Print Date: 20/01/2014



Scale 1: 2500

COPYRIGHT & DISCLAIMER: Land and Property Information LPI Panorama Ave, BATHURST 2795 www.lpi.nsw.gov.au



Neighbourhood Centre Low Density Residential R2 B1 Local Centre Medium Density Residential R3 B2 Mixed Use B4 R4 High Density Residential B5 **Public Recreation** RE1 **Business Development** B6 **Enterprise Corridor** Private Recreation RE2 **Business Park** В7 Infrastructure SP2 **Environmental Conservation** E2 **Unzoned Land** UL General Industrial IN1 SEPP (Major Development) 2005 MD SEPP (Western Sydney Light Industrial IN2 WSE Employment Area) 2009



Print Date: 20/01/2014



Scale 1: 2500

COPYRIGHT & DISCLAIMER: Land and Property Information LPI Panorama Ave, BATHURST 2795 www.lpi.nsw.gov.au